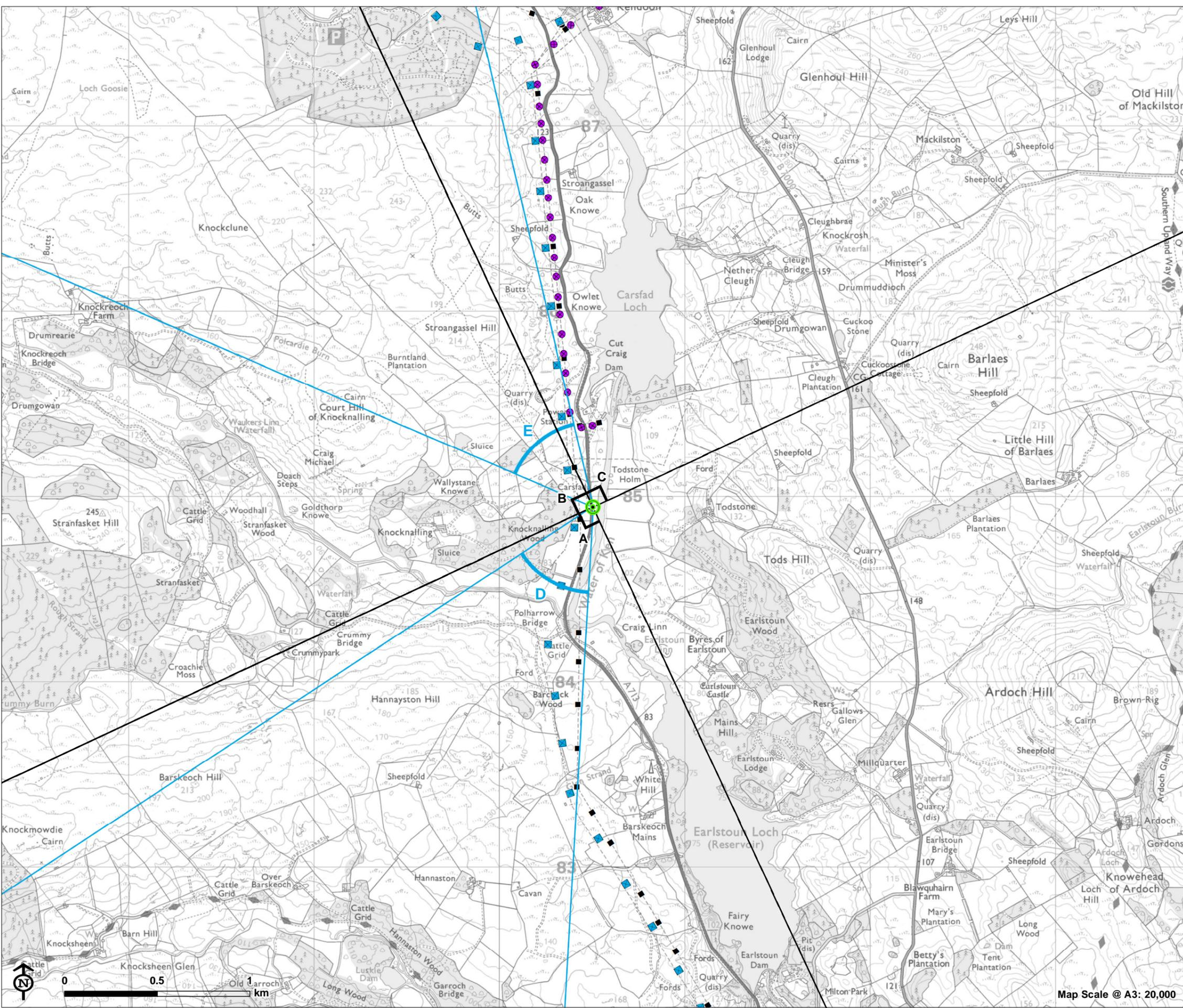


Figure 7.26.1: Viewpoint 6
Layby on A713 near Knocknalling Wood

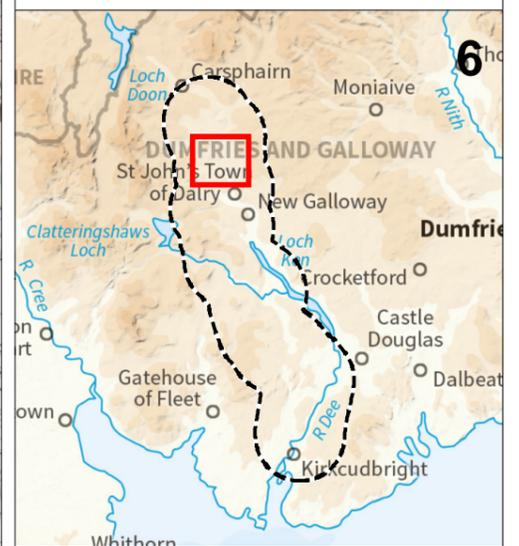


Overhead line infrastructure

- Polquhanty to Glenlee via Kendoon (steel lattice tower)
- Carsfad to Kendoon (wood pole)
- Existing tower for removal
- Viewpoint
- V 90° field of view
- V 53.5° field of view

Distance to Nearest Tower from each connection:


- N or R Tower for Removal: 0.09km
- P - G: 0.15km
- C - K: 0.44km





View A - Baseline photograph

This image provides landscape and visual context only




View A - Wireline drawing

OS reference:	260503 E 584945 N	Horizontal field of view:	90° (cylindrical projection)	Camera:	Nikon D750	Line Route key:	Polquhanity to Glenlee
AOD:	84 m	Principal distance:	522 mm	Lens:	Nikkor AF 50mm f/1.8D		Carsfad to Kendoon
Direction of view:	200°	Paper size:	841 x 297 mm (half A1)	Camera height:	1.5 m AGL		X - Existing 132kv tower removal
		Correct printed image size:	820 x 260 mm	Date and time:	20/06/2017 11:05		


Figure: 7.26.2

Viewpoint 6: Layby on A713 near Knocknalling Wood



OS reference: 260503 E 584945 N	Horizontal field of view: 90° (cylindrical projection)	Camera: Nikon D750	Line Route key: Polquhanity to Glenlee
AOD: 84 m	Principal distance: 522 mm	Lens: Nikkor AF 50mm f/1.8D	Carsfad to Kendoon
Direction of view: 290°	Paper size: 841 x 297 mm (half A1)	Camera height: 1.5 m AGL	X - Existing 132kv tower removal
	Correct printed image size: 820 x 260 mm	Date and time: 20/06/2017 11:05	

Figure: 7.26.3
Viewpoint 6: Layby on A713 near Knocknalling Wood



OS reference: 260503 E 584945 N
 AOD: 84 m
 Direction of view: 20°

Horizontal field of view: 90° (cylindrical projection)
 Principal distance: 522 mm
 Paper size: 841 x 297 mm (half A1)
 Correct printed image size: 820 x 260 mm

Camera: Nikon D750
 Lens: Nikkor AF 50mm f/1.8D
 Camera height: 1.5 m AGL
 Date and time: 20/06/2017 11:05

Line Route key: Polquhanity to Glenlee
 Carsfad to Kendoon
 X - Existing 132kv tower removal

Figure: 7.26.4

Viewpoint 6: Layby on A713 near Knocknalling Wood



View D - Wireline drawing (The view horizon has been adjusted in this image to show greater vertical visibility of the proposed overhead line)

View flat at a comfortable arm's length

OS reference:	260503 E 584945 N	Horizontal field of view:	53.5° (planar projection)	Camera:	Nikon D750	Line Route key:	Polquhanity to Glenlee
AOD:	84 m	Principal distance:	812.5 mm	Lens:	Nikkor AF 50mm f/1.8D		Carsfad to Kendoon
Direction of view:	210°	Paper size:	841 x 297 mm (half A1)	Camera height:	1.5 m AGL		X - Existing 132kv tower removal
		Correct printed image size:	820 x 260 mm	Date and time:	20/06/2017 11:05		

Figure: 7.26.5
Viewpoint 6: Layby on A713 near Knocknalling Wood




View D - Photomontage (The view horizon has been adjusted in this image to show greater vertical visibility of the proposed overhead line)

View flat at a comfortable arm's length

OS reference:	260503 E 584945 N	Horizontal field of view:	53.5° (planar projection)	Camera:	Nikon D750
AOD:	84 m	Principal distance:	812.5 mm	Lens:	Nikkor AF 50mm f/1.8D
Direction of view:	210°	Paper size:	841 x 297 mm (half A1)	Camera height:	1.5 m AGL
		Correct printed image size:	820 x 260 mm	Date and time:	20/06/2017 11:05

Line Route key: [Polquhanity to Glenlee](#)
[Carsfad to Kendoon](#)

Figure: 7.26.6
Viewpoint 6: Layby on A713 near Knocknalling Wood



View E - Wireline drawing (The view horizon has been adjusted in this image to show greater vertical visibility of the proposed overhead line)

View flat at a comfortable arm's length

OS reference:	260503 E 584945 N	Horizontal field of view:	53.5° (planar projection)	Camera:	Nikon D750	Line Route key:	Polquhanity to Glenlee
AOD:	84 m	Principal distance:	812.5 mm	Lens:	Nikkor AF 50mm f/1.8D		Carsfad to Kendoon
Direction of view:	320°	Paper size:	841 x 297 mm (half A1)	Camera height:	1.5 m AGL		X - Existing 132kv tower removal
		Correct printed image size:	820 x 260 mm	Date and time:	20/06/2017 11:05		

Figure: 7.26.7
Viewpoint 6: Layby on A713 near Knocknalling Wood



View E - Photomontage (The view horizon has been adjusted in this image to show greater vertical visibility of the proposed overhead line)

View flat at a comfortable arm's length

OS reference:	260503 E 584945 N	Horizontal field of view:	53.5° (planar projection)	Camera:	Nikon D750
AOD:	84 m	Principal distance:	812.5 mm	Lens:	Nikkor AF 50mm f/1.8D
Direction of view:	320°	Paper size:	841 x 297 mm (half A1)	Camera height:	1.5 m AGL
		Correct printed image size:	820 x 260 mm	Date and time:	20/06/2017 11:05

Line Route key: [Polquhanity to Glenlee](#)
[Carslad to Kendoon](#)

Figure: 7.26.8
Viewpoint 6: Layby on A713 near Knocknalling Wood